

Geospatial Platform Support Contract Monthly Update to Coordination Group

James Irvine,
PMO Contract Support
FGDC OS
Sept 13, 2016



Topics

- Task Order Summaries
- Shared Infrastructure and Services
- GeoPlatform.gov
- Architecture and Technology Working Group (ATWG)
- Geospatial Investment Strategy
- FGDC Business Operations Toolset
- CPIC



PMO Task Order Summary

- ❖ TO-5 Program Management Office Support
 - Support: Ardent Management Consulting
 - Travis Hardy, Director
 - Jim Irvine, Program Manager



- ❖Geospatial Platform
 - Track, coordinate, facilitate, and report to Managing Partner
- **❖**A-16 Community
 - NGDA Management Plan/NGDA MP Evaluation support
 - LMA support
 - NGDA Metadata support
 - Web based Community support





Managing Complexity.

Metadata Task Order Summary

- ❖ TO-9 Metadata Support
 - Support: Ardent Management Consulting
 - Travis Hardy, Director
 - Lynda Wayne, Subject Matter Expert



- Metadata education and outreach
- ❖NGDA metadata support
- ❖ISO Geospatial metadata editors registry
- ❖ ISO Metadata stakeholder workshop support





Contact: Roxanne Lamb, FGDC OS rhlamb@fgdc.gov

Technical Task Order Summary

TO-6 Technical Support

- ❖Support: Image Matters, Inc.
 - John Davidson
 - Harry Niedzwiadek
- Activities
 - GeoPlatform.gov
 - Cloud migration GeoPlatform.gov
 - Development (developing R-5, thru R6 FY16)
 - Operations and Maintenance GeoPlatform.gov





Contact: Roxanne Lamb, FGDC OS rhlamb@fgdc.gov

FGDC Business Operation Task Order Summary

❖ TO-4 FGDC Business Operations

The Carbon Project

KAYA

Associates.inc

MIMAGE MATTERS

- **❖**Support:
 - Image Matters, Inc.
 - Jeff Ehman
 - Harry Niedzwiadek
- Activities
 - FGDC OS business process support
 - FGDC.gov
 - Application and tool integration



Contact: Roxanne Lamb, FGDC OS rhlamb@fgdc.gov

Shared Infrastructure and Services

Cloud Hosting Services

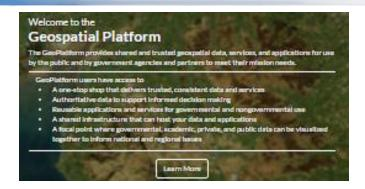


- The Geospatial Platform and the Federal Geographic Data Committee (FGDC) are offering a managed hosting service for geospatial assets to FGDC member agencies.
 - Amazon (AWS) public sector managed cloud environment
 - GovCloud-based managed cloud environment
 - ESRI managed services
 - FISMA compliant managed software stacks in both ESRI and OpenGeo are available
- More information: https://www.geoplatform.gov/hosting



GeoPlatform.gov

- ❖ Release v4 (4/2016)
 - Map Viewer updates
 - Map Manager updates
 - Wiki for data standards collaboration



- Marketplace Preview initial emphasis on elevation projects. New Landing Page, Project Viewer Tool, Publish/curate new projects and project layers.
- ❖ Release v5 (7/2016)
 - Map Manager tutorials (Creating a Map Gallery, Embedding a Map Gallery in CMS)
 - "CMS-Lite" design and prototype
 - ❖ NGDA Service Dashboard modeling, design, and prototype
 - Metadata modeling and design



GeoPlatform.gov

- * Release 6 (10/2016)
 - * "CMS Core Bundle" for new communities
 - Enhanced "Geospatial Search Tool" a new reusable GeoPlatform service for searching Data.gov Catalog
 - * "Service Dashboard" with Enhanced Service Performance Statistics
 - ❖ "O&M System Dashboard" for improved O&M
 - ❖ "Metadata Editor" Design & Model Refinement
 - ❖ GeoCONOPS and NCC Community Enhancements
 - New tutorials (Creating a Map Gallery, Embedding a Map Gallery in CMS) – available from FGDC YouTube Channel
 - Various minor fixes/enhancements




GeoPlatform.gov: Communities

- DHS GeoCONOPs Community (v2) Content/branding updated and redeployed as subsite in Production
- NCC (NGDA Collaboration Community) Updated with shared document folder (new requirement) and deployed into Production
- ❖ DHS GIRA Community MIT Lincoln Labs has delivered content to DHS; TechTeam packaging into CMS-Lite container for deploy in R6.
- US Fisheries Program collaborating on a hybrid combination of AGOL and GeoPlatform services
- ❖ NDOP Private Community Support posting very large files
- ❖3DEP Working Group Community Updates in A-16 Elevation Theme
- ❖ National Address Standards Wiki integration in A-16 Governmental Units and Administrative Boundaries Theme



GeoPlatform.gov: NGDA Web Services

- Provide access to NGDAs through web services and data download
 - NGDA Metadata Guidelines
 - Posted to GeoPlatform.gov -
 - https://cms.geoplatform.gov/sites/defau lt/files/document library/NGDA Metad ata Guidelines.pdf
 - Mid-July: NGDA update emails sent to agencies and Dataset Managers
 - Update NGDA metadata to include URLs for web services and data download
 - GeoPlatform can provide assistance to agencies interested in establishing web services







Architecture & Technology Working Group

Status: Active

- ❖ Previous meeting: 18 August, 2016 focused on
 - Draft Charter submitted for approval
 - Formal ATWG recommendation procedure
 - 3 recommendations collected via ATWG Wiki, submitted to GeoPlatform Managing Partner
 - GeoPlatform Marketing Opportunities
- ❖ Last Meeting: September 8, 9:30-10:30 ET
 - **❖**New Business:
 - GeoPlatform Feedback Mechanism: Investigate need/approach for capturing unsolicited layer feedback/VGI and transmitting information to authoritative data sources
- Next Meeting: October TBD



Architecture & Technology Working Group

- GeoPlatform Workshop: Dec 7 & 8, South Interior Building (SIB) Auditorium
 - Sponsored by GeoPlatform Managing Partner in conjunction with FGDC and NGA
 - Purpose: Present Geospatial Platform implementation and share GeoPlatform.gov functional capabilities to data stewards
 - 1. Enhance Information Sharing capabilities by encouraging dynamic information sharing
 - 2. Provide training on how to access, use, analyze, share geospatial data
 - 3. Enable community feedback



Geospatial Investment Strategy

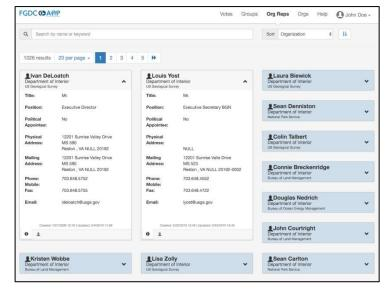
- Geospatial Investments Definitions approved by the Steering Committee and available to agencies for use
- Considerations for next steps to be included in the foundation for NSDI Strategic Framework
- Possibly include a recommendation on geospatial investments in the Transition Strategy for consideration by the next Administration



FGDC Automated Process Portal - FGDC APP

TO-4 automates FGDC business processes

- ❖1) Membership management 2) Online voting and reporting 3) Work items by committee, org., member
- Integrates business process model engine into GeoPlatform
- Card-based GUI approach
- ❖In August:
 - Database cleaning
 - Internal testing 2 modules
- ❖In September/October:
 - Internal testing 3 modules
 - Final development/help
 - Initial demo to CG (9/13)
 - FGDC OS developing role-out guidelines



Example of card-based interface



Capital Planning and Investment Control (CPIC)

USGS CPIC Reporting

- Completed the monthly EVM
 - Provided Corrective Action Plan for Cost Variance
- Completed Risk Register Updates
- Completed Performance Measures updates
- Preparing documents for upcoming Exhibit 300 Submission
- Preparing the BY18 Budget Submission documents



Questions



